## City School Crossing Guard Program Overview

DAC COMMITTEE MEETING
JANUARY 9, 2024





#### Program Background

- Originally approved by City Council in 1964
- Currently includes 24 crossing guard intersections
- Supported by 1 Program Administrator, 2 part-time senior crossing guards, and appx. 30 part-time crossing guards
- City is managing the largest Crossing Guard program in Ventura County (and has highest overall cost of any City)



#### **Program Details**

- Over 400,000 pedestrians crossed annually
- Funded entirely by City (\$20,000 per site; \$500,000/year)
- Existing locations will not change until 2025-26 school year
- Recruiting guards to staff 24 sites is an ongoing challenge
- Safety of guards & pedestrians remains #1 program priority





#### **Crossing Guard School Locations**

- 1. Acacia Elementary
- 2. Aspen Elementary
- 3. Banyan Elementary
- 4. Colina Middle
- 5. Conejo Elementary
- 6. Cypress Elementary
- 7. Earths Elementary
- 8. Glenwood Elementary
- 9. Ladera Elementary #1
- 10. Ladera Elementary #2
- 11. Lang Ranch Elementary #1
- 12. Lang Ranch Elementary #2

- 13. Los Cerritos Middle
- 14. Madrona Elementary
- 15. Maple Elementary
- 16. Meadows Arts Technology Elementary
- 17. Redwood Middle
- 18. Sequoia Middle
- 19. Sycamore Canyon #1
- 20. Sycamore Canyon #2
- 21. Sycamore Canyon #3
- 22. Weathersfield Elementary
- 23. Westlake Hills Elementary
- 24. Wildwood Elementary



#### **Program Standards and Policy**

Adopted February 14, 2023


- A. Site evaluations are based on generous minimum qualification standards, including City specific criteria to address the unique circumstances
- B. Review of a site includes traffic volume, speed limit and road width considerations to provide for a lower threshold if necessary
- C. Sites recommended for closure have a one-year grace period and if a site fails to meet the minimum criteria, the recommendations for closure will not be implemented until the site has failed a second consecutive year
- D. A Professional Engineering firm conducts pedestrian and vehicle counts at each location, including any new locations requested to the City
- E. Annual Counts are compared against program standards, to determine if locations qualify for crossing guards





#### Minimum Count Standards

Crossing Type		Minimum Peak Hour Volumes AM and PM			
		Vehicles	Pedestrians		
Uncontrolled Intersection no traffic control on higher volume approaches (2-way stop)	State	350	40		
	<b>City</b>	<b>300</b>	<b>20</b>		
All Way Stop Controlled Stop control on all approaches	State	500	40		
	<b>City</b>	<b>300</b>	<b>20</b>		
Signalized Intersection*	State	500	40		
	<b>City</b>	<b>500</b>	<b>40</b>		



<sup>\*</sup> Only signalized intersections are at Middle Schools and the Sycamore K-8 school





#### Pedestrian and Vehicle Counting

- Annual Counts by 3rd party consultant at locations, Tuesday-Thursday (avoiding rainy days)
- Count all pedestrians (grade K-8)
   Includes children on skateboards, scooters, bicycles
- Count all conflicting vehicles
   Those vehicles that enter the crosswalk





### 2023 Count Locations that <u>Do</u> Meet Standards

SCHOOL	INTERSECTION
Ladera	Arboles/Plantas
Maple	Baxter/Kimber
Wildwood	Arboles/Velarde
Earths	Redfield/Michael
Mates	La Granada/Wilder
Sycamore Cyn ES/MS	Via Rio/Calle Del Prado
Sycamore Cyn ES/MS	Via Rio/Via Las Brisas
Sycamore Cyn ES/MS	Via Rio/Via Mirabella
Colina MS	Hillcrest/Rancho
Los Cerritos MS	Erbes/Avenida de las Flores
Sequoia MS	Borchard/Theresa



#### Locations that **DO NOT** meet standards

<u>SCHOOL</u>	INTERSECTION
Aspen	Janss/Marlowe
Banyan	Lynn/Knollwood
Conejo	Conejo School/Los Feliz
Cypress	Kimber/Havenside
Glenwood	Windsor/Spalding
Ladera	Calle Damasco/Calle Almendro
Lang Ranch	Whitechapel/Sandhurst
Lang Ranch	Whitechapel/Knightsbridge
Madrona	Calle Manzanas/Marian
Weathersfield	Calandria/Darlington
Westlake Hills	Cascade/Panamint
Acacia ES/Redwood MS	Gainsborough/Dover
Redwood MS	Gainsborough/Camino Manzanas





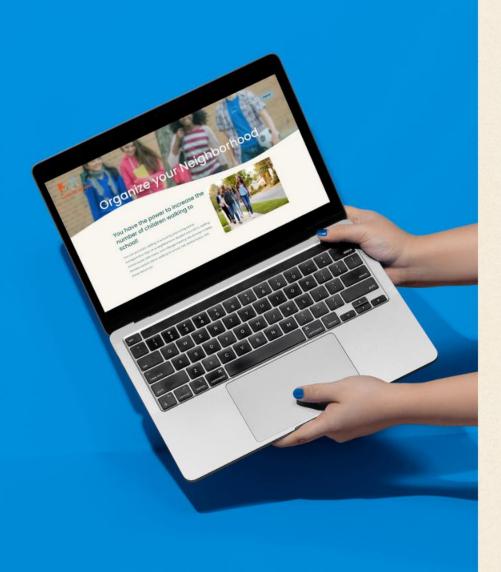
#### Locations that do NOT meet standards

School	Vehicle Count		Pedestrian Count		<ul> <li>Vehicle Standard</li> </ul>		Pedestrian Standard			
	AM	PM	AM	PM	Standard	Meets AM	<ul><li>Mee ts</li><li>PM</li></ul>	Standard	Meets AM	Meets PM
Aspen	976	1,005	2	-	300	Y	Υ	20	N	N
Banyan	1,189	934	3	5	300	Y	Y	20	N	N
Conejo	530	524	6	33	300	Y	Υ	20	N	Y
Glenwood	253	151	11	9	300	N	N	20	N	N
Ladera	268	163	18	8	300	N	N	20	N	N
Lang Ranch #2	260	218	8	16	300	N	N	20	N	N
Madrona	292	203	6	7	300	N	N	20	N	N
Acacia ES/ Redwood MS	630	642	9	27	300	Y	Y	20	N	Υ
Redwood MS	769	670	8	50	300	Υ	Υ	20	N	Υ





A grassroots toolkit to empower neighborhoods and groups to organize efforts to increase getting to school in ways other than a car and better understand the minimum requirements for crossing guards at intersections near their schools.



# spread the word

Mobile-friendly website with downloadable and editable printables, digital files, and social media content to help mobilize community efforts to get organized and engaged in as many places as possible.



### agility

Additional materials can be created as groups take on the efforts and learn what works. The City will continue to provide social media posts, flyers/cards for printing, video content, and more to bolster the efforts as they take shape within the communities.




















HILLCREST DRIVE - COLINA ELEMENTARY SCHOOL UPGRADES (COMPLETED FALL 2023)

#### Upcoming Bike & Ped Programs/Work

- 1. Undergrounding utilities Janss Road
- 2. Repairing and building new sidewalks Rancho Conejo, Lynn Rd, Hillcrest
- 3. Enhanced pedestrian crossings (25 citywide, 11 more in 2024)
- 4. Stop Signs annual program to add more stop signs as needed
- 5. Radar Feedback Signs on arterial roadways
- 6. Bike Lanes green bike lanes, dedicated bike lanes and buffered bike lanes
- 7. Traffic Calming road diets & traffic calming improvements

#### Upcoming Bike & Ped Programs/Work

- 8. Traffic Signals battery backups + yellow backplates for enhanced visibility
- 9. Close coordination with TOPD on focused enforcement and pedestrian safety
- 10. Citywide paving program (appx. \$10M/year). Best roadways in Ventura County
- 11. Bicycle Advisory Team Meetings citywide bicycle advisory team meets quarterly
- 12. Engineering Studies Active Transportation Plan, local road safety plan, ADA plan
- 13. Upgraded bus shelters citywide for safer public transit
- 14. Additional Street Lighting Avenida de los Arboles

#### Always Looking for Good People!



We're looking for people like

you,

Crossing Guards help support pedestrian safety and encourage safe driving!

Starting Pay \$23.25/hour



Apply today at www.toaks.org/careers





We're looking for people like



to become

Crossing Guards

Help support pedestrian safety, encourage safe driving, and interact with our community!

Apply today at www.toaks.org/careers











## Grahame Watts Transit & Crossing Guard Program Administrator gwatts@toaks.org

Alexandra South

Director of Strategic Communications and Public Affairs asouth@toaks.org

Nader Heydari
City Engineer
nheydari@toaks.org

